Introduction to ArcGIS Online: A User-Friendly Tool for Creating Interactive Web Maps

Cary Chadwick & Emily Wilson May 8, 2012





Welcome to the CLEAR Webinar Series!

This is the third webinar in the 2012 series:

- Introduction to Buildout Analyses, Now Online
- LID in CT: A Virtual Tour of Where it's Working, Now Online
- Introduction to ArcGIS Online, May 8
- Community Food Security in CT, July 10
- Climate Change Adaptation, September 11
- Green Infrastructure, October 16
- CT's Changing Landscape Revisited, November 13

Suggestions? Email clear@uconn.edu

How to Participate in the Webinar


File View Help]
Audio Audio Mode Use Telephone Use Mic & Speakers Dial: 213-286-1201 Access Code: 616-522-718 Audio PIN: 72 If you're already on the call, press #72# now.	
Questions	
[Enter a question for staff]	
GoToWebinar Webinar ID: 977-124-241 GoToWebinar™	J

- Open and close your Panel
- View, Select, and Test your audio
- Submit text questions
- Pause for Q&A
- Polling
- Recording http://clear.uconn.edu
- Watch out for awkward pauses





Center for Land Use Education and Research



CLEAR's Mission: To provide information, education and assistance to land use decision makers in support of balancing growth and natural resource protection.





University of Connecticut

- College of Agriculture, Dept. of Extension
- College of Agriculture, Dept. of Natural Resources
- Connecticut Sea Grant

- **Connecticut NEMO**
- **National NEMO Network**
- EAR Program **Geospatial Training Program**
 - Land Use Academy
 - **Extension Forestry Program**
 - Lab for Earth Resource Information Systems
 - **Green Valley Institute**






and Natural Resources

CLEAR's Geospatial Training Program

Hands-on Short Courses in Geospatial Technologies:

- Geographic Information System (GIS)
- Global Positioning System (GPS)

Interactive Web Mapping (ArcGIS Online, Google Maps, Google Earth)



http://clear.uconn.edu/geospatial



University of Connecticut College of Agriculture

and Natural Resources

Webinar Agenda

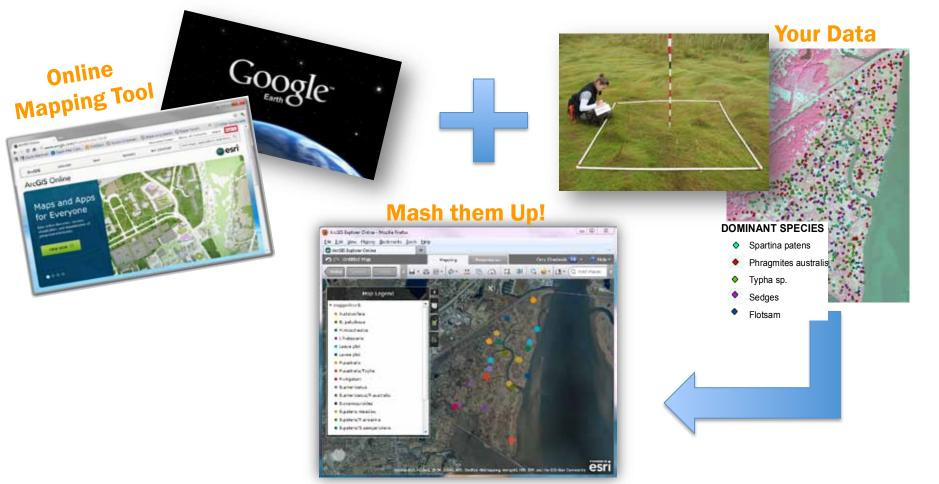
- **1. Introduction to Web Mapping**
- 2. Move over Google, ArcGIS Online is here!
- **3. The ArcGIS Online Map Viewer**
- **4. ArcGIS Explorer Online**
- **5.** Sharing Maps, Embedding and Creating Web Mapping Applications
- 6. Extras: Esri Smartphone App, Resources, Training
- 7. Demos and Q& A



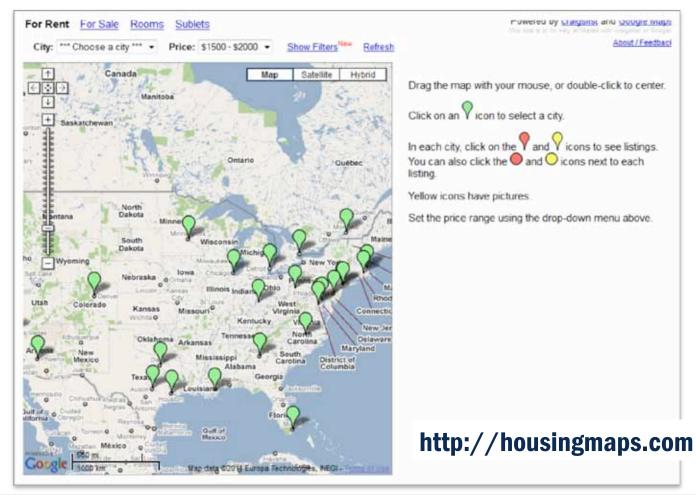
and Natural Resources

Interactive Web Maps = "Mashups"

Mashups combine separate, stand-alone services or data sources to create a new, value-added product



The World's First Mapping Mashup







CLEAR



© University of Connecticut. The University of Connecticut supports all state and federal laws that promote equal opportunity and prohibit discrimination.

The Mashup Scale of Difficulty



ArcGIS Online Map Viewer ArcGIS Explorer Online Google Maps My Maps Google Fusion Tables

Range of Techniques

ArcGIS Online Web Apps ArcGIS Public Maps Gallery Customized KML Out-of-the-box API maps Creating Map Services

Mobile Mapping Apps Customized Mapping APIs, custom HTML, JavaScript, Administering ArcGIS Server, **Database Integration**






*touched on in this

© We bindf Connecticut. The University of Connecticut supports all state and federal laws that promote equal opportunity and prohibit discrimination.

Audience Poll

How would you rate your level of GIS expertise?





University of Connecticut College of Agriculture

and Natural Resources

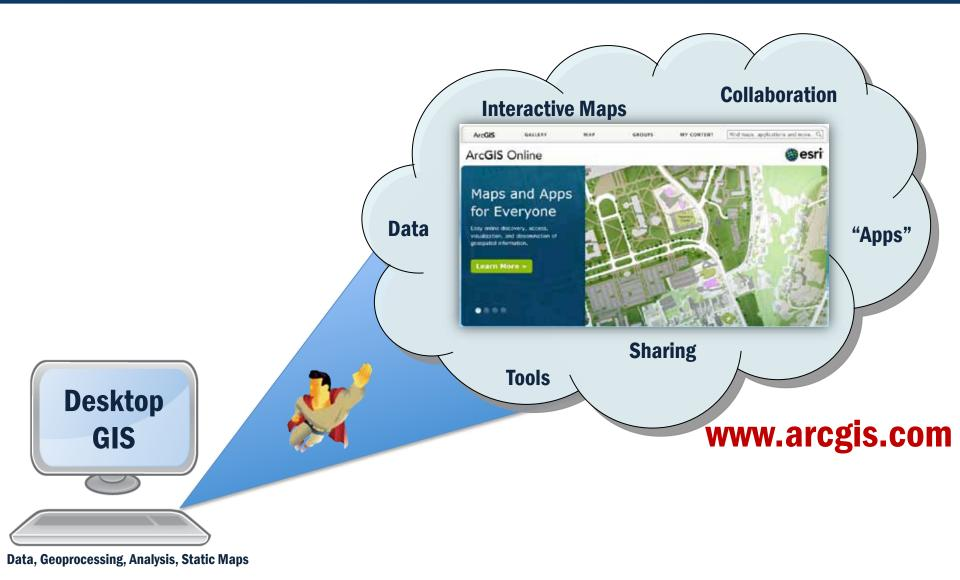
So Why Not Google?

Google paved the way for online maps. But...

ArcGIS Online has a vast GIS Kingdom behind it (Esri)



Esri's ArcGIS Online takes ArcGIS to the Cloud



So What Exactly IS ArcGIS Online?

Esri says, "ArcGIS Online is a free, cloud based content management system for working with geographic information"

We say, "ArcGIS Online is a free, simple to use tool for creating interesting, interactive web maps by combining your own data with other public map resources. And, it's wicked cool."

Key Functions:

- Create and store web maps
- Two separate web mapping tools for developing maps
- Web-enable your desktop GIS data
- Share maps, data and applications
- Find relevant basemaps, data and configurable GIS resources
- Collaborate with people all over the world
- Manage content and user groups
- Smartphone enabled





Accessible through a website or mobile device

What You Need to Get Started

arcgis.com

1. Internet Access



2. A Free Esri Global Account

Sign In	
Username:	cchadwick
Password:	•••••
	Need help signing in?

3. Something to Map!



Helpful but not necessary



Supported Formats for ArcGIS Online

Supported Map Types:

- ArcGIS Online Web Map
- Map Package (.mpk)
- ArcMap Document (.mxd)
- ArcGlobe Document (.3dd)
- ArcScene Document (.sdx)
- ArcReader Document (.pmf)
- Tile Package (.tpk) (ArcGIS 10.1)



Supported Map Layers

- Feature Services
- Map Services From
- Image Services <
- KML
- WMS
- Shapefile (.zip)
- Delimted Text (.csv, .txt)
- GPS (.gpx)
- Layer packages (.lpk)
- ArcGIS Explorer layer (.nmc)
- "Map notes" layer (stored in an ArcGIS Online web map)

From your ArcGIS Server or hosted via ArcGIS Online Subscription services (coming soon)

You Don't Always Need Your Own Data

Map Services are Everywhere!

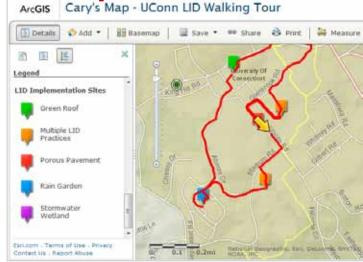
Connecticut Environmental Conditions Online (CT ECO)

http://www.cteco.uconn.edu

	Connecticut Enviro			
Maps FG	uides Data Fraining			
Download Data Map Ser	vices Geoprocessing Tools			
Map Services				
Base Map	Map Service Name: Base_Map			
Base Map Political Northeast US	ArcGIS Server URL: http://www.ch	ecoapp2.uconn.edu/arcgis/services/	maps/Base_Map	
Hurricane Surge	2348-23			
Elevation and Bathymetry		in ArcMap (ArcGIS 9.3 or more recent re		
Habitat	Contractor 10	al alcosh factors als of side recent to	observed.	
Open Space	the part of the			
Soils				
TITIC				
Bedrock Geology	Layer List	Data Guide	Metadata	
Surficial Materials	Quad Index	1.1	Quad Index	
Quaternary Geology	Town Index	+	Town Index	
Erosion Susceptibility	County Index	* (County Index	
Watershed	Planning Region Index House District Index	19	Planning Region Index House District Index	
Water Resource	Senate District Index	2	Senate District Index	
Management	US Congress District Index	•	US Congress District Index	
Ortho 1990	Geographic Names Geographic Place Names	10	Geographic Names Geographic Place Names	
Ortho 2004	Arport		Arport	
Ortho 2006 Color NAIP	Route		Route	
and the second second second	Streets		No metadata available	
Ortho 2008 4Band NAIP	Railroad Named Waterbody Line		Railroad Named Waterbody Line	
Ortho 2010 48and NAIP	Named Waterbody Poly	- C	Named Waterbody Poly	
Ortho 2008 Urban Area	Waterbody Line	* 1	Waterbody Line	
Color	Waterbody Poly		Waterbody Poly	
Ortho 2009 CRCOG	Hydrography Line Hydrography Poly		Hydrography Line Hydrography Poly	
Culor	Connecticut Town Line		Connecticut Town Line	
Ortho 2004 Coast Color	Connecticut Town Poly	P	Connecticut Town Poly	
Ortho 2004 Coast	Connecticut Mainland Poly Connecticut Mainland Line		Connecticut Mainland Poly Connecticut Mainland Line	
Infrared	Connecticut State Line		Connecticut State Line	
Ortho 2005 Coast	Connecticut State Poly	+	Connecticut State Poly	
Infrared	CT and Vicinity Town Line		CT and Vicinity Town Line	
Ortho 2010 Coast 4Band	CT and Vicinity Town Poly Northeast State Line		CT and Vicesity Town Poly	
Andrea	Northeast State Line Northeast State Poly		Northeast State Line Northeast State Poly	

End Products

Web Maps!





Web enabled content:

ArcGIS	GALLERY		MAP GROUPS	NY CONT	ENT Find a	aps, applicatio	ns and more Q
Si How	2	Add	Ben Cruste Map 👸 Diers 🗙	billing (int H	res 70. •		Using 0% of 208
and Carvell	10		▲Title	Туре	Modified	Shared	skze
	23	12	Cary's RI Test Map	Web Map	Jan 23, 2012	Not Shared	5 X3
	10	12	CLEAR GTF	Web Map	Mar 29, 2012	Everyone	15 KB
	13	82	Connecticut Base Hap	web Map	Mar 1, 2012	Everyone	29 (0)
	13	10	Connecticut Shelfuheres Information	Web Map	Mar 15, 2013	Everyone	10 KB
	12	100	CT 20120 coastal 4band withe	Web Map	Mar 13, 2012	Everyone	149
	173	10	Development Potoosal	Web Map	Mar 6, 2012	Everyone	5 KB
	13	0	Eagleville Brook Watershed, UCons	Map Service	Feb 27, 2012	Everyone	1.63
	123	0	FEMA_2008_Floodzones	Map Service	Mar 8, 2012	Everyone	1.63

Interactive Websites:



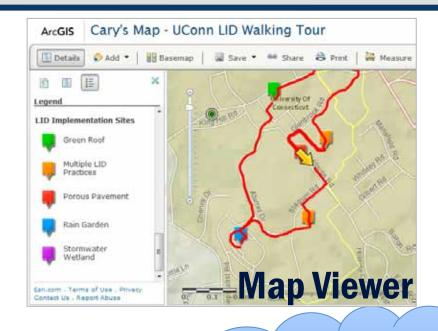
Two Different Mapping Applications

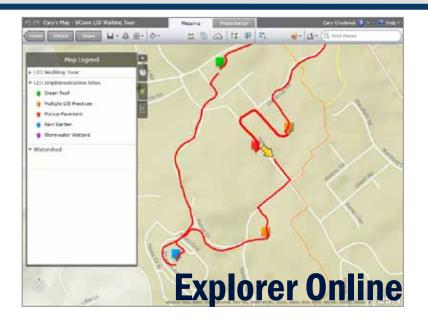
ArcGIS Online has TWO

mapping tools:

The Map Viewer

Explorer Online





Cary's Map - UConn LID Walking Tour



Map Description Page

OK, what's the difference?!

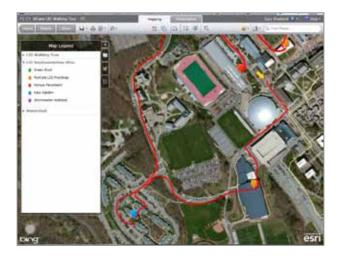
ArcGIS Map Viewer:

- Simple, user friendly interface
- Provides access to basemaps and map services
- User can create new data, customize display
- Built on Javascript API (can use on iPhone/iPad)

ArcGIS Explorer Online:

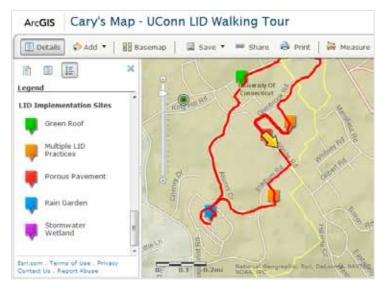
- More "gadgets"
- Slicker interface
- Presentation mode
- More GIS functions
- Uses Microsoft Silverlight browser plugin (can't use on iPhone/iPad)





ArcGIS Online Map Viewer - Key Functions

- Built in basemaps, searchable data layers
- Built in tools:
 - measure features
 - bookmark locations
 - address/placename search
 - customization tools (colors, pop-ups, etc.)
 - print and share
- Add data from multiple sources:
 - layer from file (SHP, GPX, TXT, CSV)
 - layer from web (map service, WMS, KML, CSV)
 - search for layer (published by organizations that have made their map services accessible)
 - editable layer (map notes)
- Easy to use, less "buggy" than ArcGIS Explorer Online
- Works on iPad/iPhone. Yay!



Live DEMO: The ArcGIS Online Map Viewer



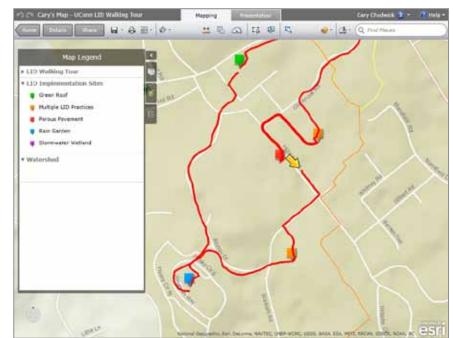


University of Connecticut

© University of Connecticut. The University of Connecticut supports all state and federal laws that promote equal opportunity and prohibit discrimination.

ArcGIS Explorer Online- Key Functions

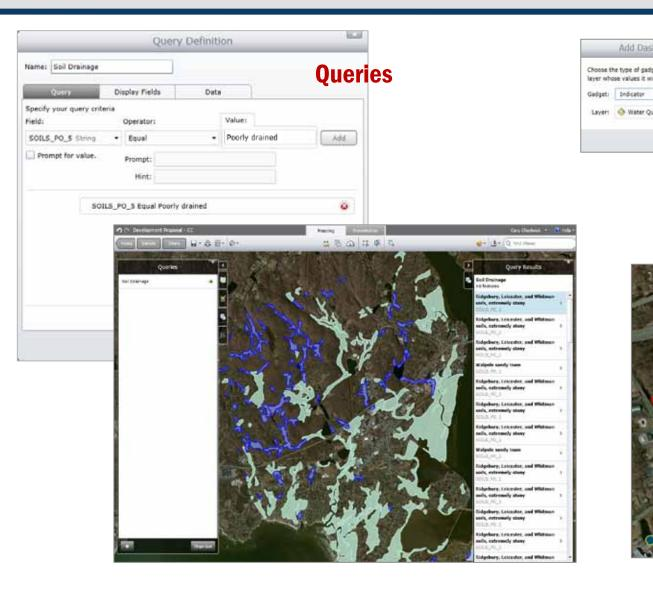
- Similar to the Map Viewer:
 - basemaps
 - basic tools and customization
 - add data from multiple sources
 - print and share
- Additional Functions:
 - Perform data queries
 - Add "Dashboard Gadgets"
 - Presentation Mode
 - "slicker" interface
- **Important Notes:**
- Requires the Microsoft Silverlight Browser Plugin
- Generally found to be more "buggy" than the Map Viewer



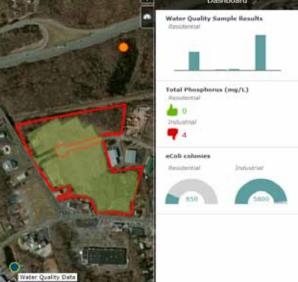
The ArcGIS Explorer Online GUI



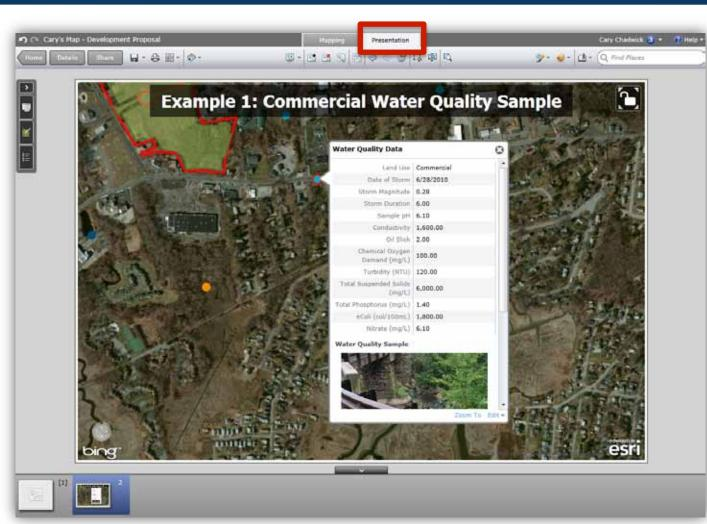
Other Nifty Functions – Queries and Gadgets



you would like to add and the		Configure Gauge	14
splay.	Titlei	eCel stieries	Þ
•	Caption:		Ð
Samples •	Style	Mall Donat	
OK Cancel	Colore	E 10	
UN CITCH	Name Field:	Land Use	
	Value Field:	eColi (col/300ml.)	
	Target Value:	6003	Þ
	Operation:	Sun	- 14 ju
	Value Label:	Value	
		2 Display comparison padget	
		OK OK	Carcel
			- Constant



Other Nifty Functions – Presentation Mode



- Create "Slides"
- Save Presentation
- Run Presentation
- Embed Presentation

Live DEMO: ArcGIS Explorer Online







© University of Connecticut. The University of Connecticut supports all state and federal laws that promote equal opportunity and prohibit discrimination.

ArcGIS Online Groups, Sharing & Publishing Tools

Ways to Share Your Maps:

- Make your map "public"
 - Searchable, embeddable, tag-based
 - Create and participate in Groups
- Share via URL, Social Media, email
- Embed in third party site:
 - Via HTML code snippet
 - Hosted or downloadable web application template
 - ArcGIS Online Map Gallery template

(http://tinyurl.com/PublicMapGallery







	Training	ArcGIS On	lline	We Love Map
ry)	Access links to years and the			More Maps
	171	-	STORE NO.	No balance, dr owne
	1000	100		terry billers broom Researches (17 gen bet
	Datest Teacore	man (20 mining Teal	Sarry's Proc. of Source and Source	Annes Ampireli An Ani Ionica (1754)
1	100		The second	Help Us Out
	prove the	10.00	ANT R	A sea have a road to a think the second second
	Carel Mar Jananghan	at us weing fee	man up stating fair	
	atom and	250		
9	clusted samples	And Bridge Associat		
	RAD.	0 •		
÷	The sky is the limit			In the second second
54	There is a section to be set of a section of the se	AND MADE THE ME AND AN AND THE AND		1 Cardina

Live DEMO: Sharing Techniques





University of Connecticut College of Agriculture

and Natural Resources

Extra Food for Thought

- ArcGIS Online for Organizations
- Esri Smartphone App
- Resources and Training
- Contact Info
- **Q&A**

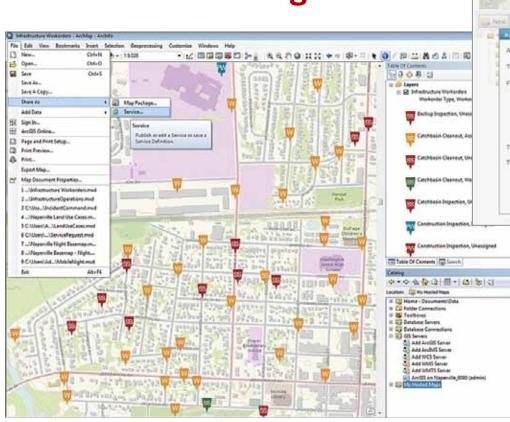






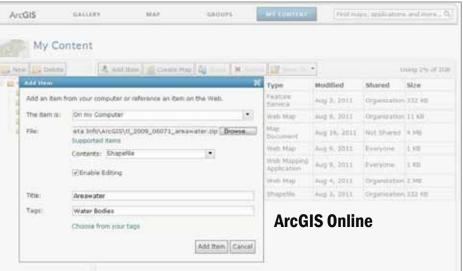
© University of Connecticut. The University of Connecticut supports all state and federal laws that promote equal opportunity and prohibit discrimination.

Subscription Based Services – Coming Soon!



ArcGIS Online for Organizations

ArcGIS Desktop



- Publish map services without need for ArcGIS Server software
- Manage user roles, access and security
- Personalized ArcGIS Online homepage and URL
- Beta Fall 2011, release Q2 2012?
- Cost?

Example: Geospatial Platform







© University of Connecticut. The University of Connecticut supports all state and federal laws that promote equal opportunity and prohibit discrimination.



- Access map galleries
- Navigate
- Search, identify, measure
- Collect, modify, share data
- Develop custom applications













© University of Connecticut. The University of Connecticut supports all state and federal laws that promote equal opportunity and prohibit discrimination.

• Access map galleries







© University of Connecticut. The University of Connecticut supports all state and federal laws that promote equal opportunity and prohibit discrimination.

- Access map galleries
- Open saved maps







© University of Connecticut. The University of Connecticut supports all state and federal laws that promote equal opportunity and prohibit discrimination.

- Access map galleries
- Open saved maps
- Navigate







© University of Connecticut. The University of Connecticut supports all state and federal laws that promote equal opportunity and prohibit discrimination.

- **Access map galleries**
- **Open saved maps**
- **Navigate**
- **Measure**

att. AT&T	ন্ন 10:17 AM ● 🖇 95% 🗩
Мар	Map Tools
	Measure Distance Measure distances between points
	Measure Area Measure areas of polygons
	0





College of Agriculture and Natural Resources

- Access map galleries
- Open saved maps
- Navigate
- Measure
- Search and Identify Features







- Access map galleries
- Open saved maps
- Navigate
- Measure
- Search and Identify Features
- Collect, Modify and Share Data








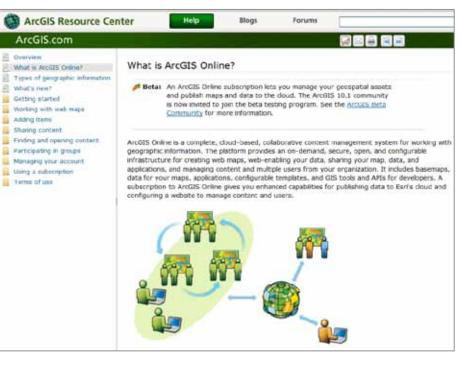
College of Agriculture and Natural Resources

Helpful Resources

http://tinyurl.com/ArcGISOnline

The ArcGIS Online User's Guide The ArcGIS Online Blog The ArcGIS Online Forum US!







University of Connecticut

© University of Connecticut. The University of Connecticut supports all state and federal laws that promote equal opportunity and prohibit discrimination.

and Natural Resources

Hands On Training

UConn CLEAR Geospatial Training Program

Using ArcGIS Online to Create and Share Interactive Web Maps June 7th 9 AM-4:30 PM Haddam, CT



Thanks!

http://clear.uconn.edu



Cary Chadwick cary.chadwick@uconn.edu

Emily Wilson emily.wilson@uconn.edu





and Natural Resources









© University of Connecticut. The University of Connecticut supports all state and federal laws that promote equal opportunity and prohibit discrimination.